CAPITA



B4245 Traffic and Transportation Review Road Safety Report

September 2018



Project No: CS/95831 Doc Ref: Rev:

Client: Monmouthshire County Council

Issue Date: September 2018

B4245 Traffic and Transportation Review Road Safety Report

| | Name | Signature | Date |
|----------|-------------------|------------|------------|
| Author | Sue Price | 5. M. Pine | 28/09/2018 |
| Checker | Katerina Ermilova | Kerne | 28/09/2018 |
| Approver | Dave James | | 28/09/2018 |

Issue Record

| Rev | Date | Description/Comments | Author/Prepared by: | Approved for Issue by: |
|-----|------|----------------------|---------------------|------------------------|
| | | | | |
| | | | | |
| | | | | |
| | | | | |
| | | | | |



GENERAL DISCLAIMER:

This report has been prepared by Capita Property and Infrastructure Limited (Capita) in favour of Monmouthshire County Council ("the Client") and is for the sole use and benefit of the Client in accordance with the agreement between the Client and Capita dated 29th May 2018 under which Capita's services were performed. Capita accepts no liability to any other party in respect of the contents of this report. This report is confidential and may not be disclosed by the Client or relied on by any other party without the express prior written consent of Capita.

Whilst care has been taken in the construction of this report, the conclusions and recommendations which it contains are based upon information provided by third parties ("Third Party Information"). Capita has for the purposes of this report relied upon and assumed that the Third Party Information is accurate and complete and has not independently verified such information for the purposes of this report. Capita makes no representation, warranty or undertaking (express or implied) in the context of the Third Party Information and no responsibility is taken or accepted by Capita for the adequacy, completeness or accuracy of the report in the context of the Third Party Information on which it is based.

FREEDOM OF INFORMATION:

Capita understands and acknowledges the Authority's legal obligations and responsibilities under the Freedom of Information Act 2000 (the "Act") and fully appreciates that the Authority may be required under the terms of the Act to disclose any information which it holds. Capita maintains that the report contains commercially sensitive information that could be prejudicial to the commercial interests of the parties. On this basis Capita believes that the report should attract exemption from disclosure, at least in the first instance, under Sections 41 and/or 43 of the Act. Capita accepts that the damage which it would suffer in the event of disclosure of certain of the confidential information would, to some extent, reduce with the passage of time and therefore proposes that any disclosure (pursuant to the Act) of the confidential information contained in the report should be restricted until after the expiry of 24 months from the date of the report.



Contents

| 1. | Introduction | 1 |
|----|---------------------------------|---|
| 2. | Route Statistics | 2 |
| 3. | Route Analysis | 4 |
| 4. | Conclusions and Recommendations | 7 |

Figures

Figure 1 - Stick Diagram: 01/10/2012 to 30/09/2017 Magor Figure 2 - Stick Diagram: 01/10/2012 to 30/09/2017 Roiget Figure 3 - Stick Diagram: 01/10/2012 to 30/09/2017 Caldicot Figure 4 - Stick Diagram: 01/10/2012 to 30/09/2017 Portskewett



1. Introduction

The B4245 is a single carriageway route which runs from its junction with the A48 Chepstow Road, Langstone to the west to the A48 Parkwall Roundabout near Pwllmeyric to the east.

The seven mile length of the route being studied within Monmouthshire County Council starts just east of the M4 junction 23A, connecting the communities of Magor, Undy, Rogiet, Caldicot and Portskewett to the end of the route at the A48 Parkwall Roundabout. The route serves urban residential communities and the Severn Bridge Industrial Estate, connected by largely rural stretches of carriageway.

The collision statistics for this section of B4245 have been assessed, with analysis then split in into individual links, depending in the varying nature of the road.



2. Route Statistics

Accidents (Table 1)

During the study period (October 2012 – September 2017) there were 36 accidents along the studied 7 mile section of the B4245, of these 5 (14%) were serious and 31 (86%) were slight.

The month with the highest number of accidents was March with 6 (17%), followed by October with 5 (14%). There were no accidents during December.

Thursday was the day of the week with the highest number of accidents at 10 (28%), closely followed by Wednesday with 9 (25%).

As is to be expected, the highest number of accidents occurred in a peak hour (16.00 -17.00) with a total of 5 (14%), the remainder were fairly evenly spread from 08.00 – 19.00 hours. Three accidents (8%) occurred between 05.00- 06.00 hours in the morning.

26 accidents (72%) occurred during the hours of daylight and 10 (28%) during darkness which corresponds with the national average figure for collisions in the dark.

31 accidents (86%) occurred on a dry road surface with the remainder on a wet road surface.

The accident rate for the whole route has been calculated and amounts to 207 accidents per billion vehicle miles, as compared with 608 accidents per billion vehicle miles on all B & C roads in Great Britain.

Casualties

There were 59 casualties over the 5 year period of which 7 were serious (12%) and 52 slight (88%).

Of these, 7 were motorcyclists (12%), 5 were pedestrians (8%) and 5 (8%) were pedal cyclists. Therefore, vulnerable road users account for 29% of the total casualties.

32 of the casualties were car or goods vehicle drivers (54%) with 10 (17%) were passengers.

Manoeuvres

11 collisions (31%) involved turning vehicles. Of these, 9 were right turners (25%) and 2 were left turners (5%).

There were 9 (25%) shunts, 6 head on accidents (17%) and 2 (5%) single vehicle accidents.

3 accidents (8%) involved skidding and 4 (11%) involved loss of control.



Table 1: B4245 Summary of accidents - 01/10/2012 and 30/09/2017

| 'ear | | Hour sta | arting | Accident Severity | | |
|----------------------|----|----------|--------|-------------------|------------|--|
| 2012 | 2 | 00:00 | 1 | Fatal | 0 | |
| 2013 | 7 | 01:00 | 0 | Serious injury | 5 | |
| 2014 | 5 | 02:00 | 0 | Slight injury | 31 | |
| 2015 | 7 | 03:00 | 0 | Total | 36 | |
| 2016 | 11 | 04:00 | 1 | | | |
| 2017 | 4 | 05:00 | 3 | Light conditions | | |
| Total | 36 | 06:00 | 0 | Dark | (Lit 9) 10 | |
| | | 07:00 | 1 | | | |
| Month | | 08:00 | 3 | Light | 26 | |
| Jan | 3 | 09:00 | 1 | | | |
| Feb | 3 | 10:00 | 0 | Road surface | | |
| Mar | 6 | 11:00 | 3 | Wet | 5 | |
| Apr | 4 | 12:00 | 2 | Dry | 31 | |
| May | 4 | 13:00 | 3 | Ice/snow | 0 | |
| Jun | 1 | 14:00 | 1 | | | |
| Jul | 3 | 15:00 | 2 | Road user | | |
| Aug | 2 | 16:00 | 5 | Pedestrian | Adult 4 | |
| Sep | 3 | 17:00 | 2 | | Child 1 | |
| Oct | 5 | 18:00 | 3 | Pedal cyclist | Adult 4 | |
| Nov | 2 | 19:00 | 2 | | Child 1 | |
| Dec | 0 | 20:00 | 1 | Powered two wheel | 7 | |
| Total | 36 | 21:00 | 1 | | | |
| | | 22:00 | 0 | Manoeuvre | | |
| Day | | 23:00 | 1 | Right turn | 9 | |
| Mon | 2 | Total | 36 | Left turn | 2 | |
| Tues | 5 | | | Shunt | 9 | |
| Wed | 9 | | | Head-on | 6 | |
| Thurs | 10 | | | Single vehicle | 2 | |
| Fri | 4 | | | (non pedestrian) | | |
| Sat | 3 | | | | | |
| Sun | 3 | | | Casualty types | | |
| Total | 36 | | | Driver/Rider | 44 | |
| | | | | Passenger | 10 | |
| Other common factors | | | | Pedestrian | 5 | |
| Skid 3 | | | | Casualty Severity | | |
| Loss of control 4 | | | | Fatal | 0 | |
| Alcohol | | | | Serious injury | 7 | |
| Road Works | 0 | | | Slight injury | 52 | |
| Circulatory C' | - | | | Total | 59 | |



3. Route Analysis

The studied route was split into urban and rural sections for the purpose of this analysis.

Magor: Figure 1

During the five year study period there were 10 accidents (Reference numbers 1 to 10), of which 1 was serious and 9 were slight, resulting 19 casualties along the urban 1.5 mile length of the route running through Magor.

Three of the accidents involved right turning vehicles, two of which involved a car and a motorcyclist. Three of the accidents were shunts and two were head on accidents between two cars with one of these resulting in a serious injury.

One accident occurred on the roundabout and involved a car and a cyclist.

One accident involved a driver who had a medical episode and one where a driver waiting to turn left was struck on its offside by an oncoming vehicle.

Eight of the accidents occurred during daylight (80%) and two (20%) during darkness.

No heavy goods vehicles were involved in any of the accidents along the route in Magor.

The accident rate for this section of the B4245 has been calculated at 268 vehicles per billion vehicle miles.

Rural Carriageway from the Eastern Boundary of Magor to the Western Boundary of Rogiet: Figure 2

During the five year study period there were 5 slight accidents (Reference numbers 11,13,16,17 & 18) and 6 casualties along the rural 1 mile stretch of carriageway.

Three of these accidents occurred on the Green Farm bends:

- a car clipping the rear of a motorcycle;
- a single vehicle loss of control; and
- an oncoming vehicle causing vehicles to break suddenly and shunt.

The other two accidents involved a three vehicle shunt and a car overtaking a pedal cyclist.

Three of the accidents occurred during daylight (60%) and two (40%) during darkness. This exceeds the national average for collisions in the dark.

No heavy goods vehicles were involved in any of the accidents along the rural section of the route from Magor to Rogiet.

The accident rate for this section of the B4245 has been calculated at 259 accidents per billion vehicle miles.

CAPITA

Rogiet: Figures 2 & 3

During the 5 year study period there were 6 accidents (Reference numbers 12,14,15,19,20 & 26) of which 1 was serious and 5 were slight, resulting in 12 casualties along the urban 0.7 mile length of route running through Rogiet.

Two of the accidents involved right turning vehicles, one of which involved a car and a motorcyclist.

Two of the accidents involved reversing vehicles on/off driveways, one involving an oncoming motorcyclist.

One accident was a head on and one a shunt.

Four of the accidents occurred during daylight (67%) with two (33%) during darkness. This figure of 33% exceeds the national average for accidents in the dark.

No heavy goods vehicles were involved in any of the accidents along the urban section of the route through Rogiet.

The accident rate for this section of the B4245 has been calculated at 371 accidents per billion vehicle miles.

Caldicot: Figures 3 & 4

During the 5 year study period there were 12 accidents (Reference numbers 21,22,23,24,25,27,28,29,30,31,33 & 35). Three serious and 9 slight accidents resulted in 17 casualties, along the urban 1.5 mile length of route running through Caldicot.

The three serious accidents involved the following conflicts:

- a head on;
- a car and a motorcyclist; and
- a car and a pedestrian.

Overall, eight accidents involved vulnerable road users: one motorcyclist, three pedal cyclists and four pedestrians.

Three of the collisions involved a right turning vehicle, one where a pedestrian was injured and one where a pedal cyclist was injured.

There were two pedestrian accidents, one involving a goods vehicle and one where a car reversed into two pedestrians. Only one pedal cyclist accident occurred, due to a collision with a car.

Two of the collisions were shunts.

One accident involved a motorcyclist overtaking a parked car and colliding with an oncoming vehicle.



Eight of the accidents (67%) occurred during daylight and four (33%) during darkness. 33% exceeds the national average for accidents in the dark.

No heavy goods vehicles were involved in any of the accidents along the urban section of the route through Caldicot.

The accident rate for this section of the B4245 has been calculated at 348 accidents per billion vehicle miles.

Mitel Roundabout to A48 Parkwall Roundabout: Figure 4

During the 5 year study period there were 3 slight accidents (Reference numbers 32,34 & 36) resulting in 6 casualties along the rural 1.9 mile length of route from the Mitel Roundabout to the A48 Parkwall Roundabout.

One accident involved a motorcyclist who lost control on a right hand bend. There was also a head on accident on the same bend. The third accident involved a right turning vehicle.

All three accidents occurred during daylight.

No heavy goods vehicles were involved in any of the accidents along the rural section of the route from the Severn Bridge Industrial Estate to the A48 Parkwall Roundabout junction.

The accident rate for this section of the B4245 has been calculated at 73 accidents per billion vehicle miles.



4. Conclusions and Recommendations

Accident rates calculated for the studied route and individually considered urban and rural sections of carriageway have been compared with the national figures for urban and rural B roads published in the DfT Reported Road Casualties Great Britain 2016 Annual Report. All accident rates for the B4245 were considerably lower than the national averages. There were no fatalities in the study area within the five year period analysed and no accidents involving heavy goods vehicles.

Of the collisions reported:

- A high proportion of accidents involved a right turning vehicle colliding with another vehicle on the main road and with motorcyclists in particular.
- Between Magor and Caldicot a high number of accidents involved vulnerable road users. It
 is recommended that speed surveys are undertaken and consideration be given to the
 introduction of traffic calming measures.
- In Caldicot 33% of accidents occurred in the dark, which is above the national average. It is recommended that lighting levels are reviewed.

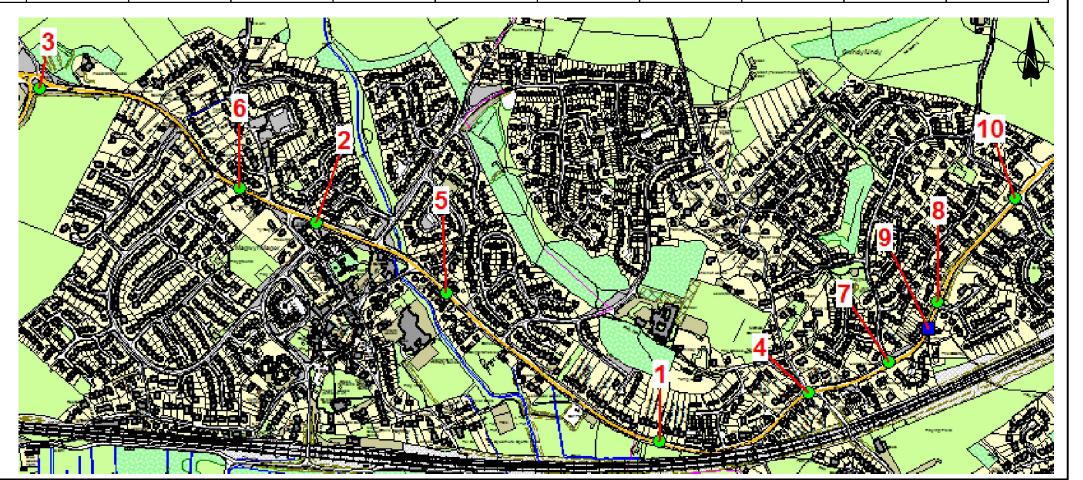
It is therefore recommended that:

- Between Magor and Caldicot a series of speed surveys are undertaken and consideration be given to the introduction of traffic calming measures.
- The existing lighting levels in Caldicot are reviewed.



Figures

| | 1 | 2 | 3 | 4 | 5 | 6 | 7 | 8 | 9 | 10 |
|-----------------|---|--------------------------|-------------------------|--|--------------|----------------------|--------------------------|----------------------|------------------------|--------------------------|
| Police Ref: | 00100/16 | 11617 | 14417 | 00239/14 | 29117 | 00334/16 | 00544/16 | 00595/13 | 00740/13 | 00851/13 |
| Day: | Thurs day | Friday | Wednesday | Wednesday | Thursday | Wednesday | Wednesday | Sunday | Thursday | Wednesday |
| Date: | 03/03/2016 | 31/03/2017 | 03/05/2017 | 21/05/2014 | 06/07/2017 | 20/07/2016 | 23/11/2016 | 06/10/2013 | 28/11/2013 | 23/10/2013 |
| Time: | 16:42 | 12:19 | 05:46 | 18:41 | 13:00 | 17:40 | 08:13 | 16:10 | 04:08 | 18:24 |
| Visibility: | Light | Light | Light | Light | Light | Light | Light | Light | Dark | Dark |
| Road Condition: | Dry | Dry | Dry | Dry | Dry | Dry | Dry | Dry | Dry | Dry |
| Severity: | Slight | Slight | Slight | Slight | Slight | Slight | Slight | Slight | Serious | Slight |
| Conflict: | C * C | x c 1 | * PIC | <u>↑</u> *< M/C | * \(\c) | x c + | * c | C C C | c | /M/C |
| Weather: | Fine-no wind | Fine-no wind | Fine-no wind | Fine-no wind | Fine-no wind | Fine-no wind | Fine-no wind | Fine-no wind | Fine-no wind | Fine-no wind |
| CFs: | Impaired by drugs (illicit or medical). | Failed to look properly. | Poor turn or manoeuvre. | Failed to judge other persons path or speed. | Fatigue. | Following too close. | Failed to look properly. | Following too close. | Exceeding speed limit. | Failed to look properly. |



Purpose of Issue Reference Plan Classification

Commercial in Confidence

monmouthshire sir fynwy

B4245 From Parkwall R/A to east of the M4 Junction 23A

Stick Diagram - 01/10/2012 to 30/09/2017 Magor

Scale @ A3 NTS ΚE

05/09/2018

Project No. CS/090215

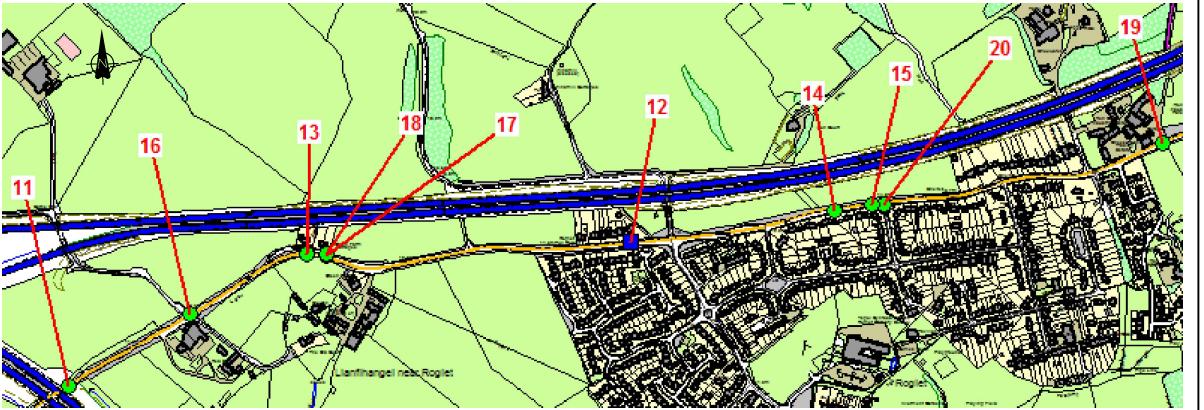
Drawing Identifier BS119
Project - Originator - Zone - Level - File Type - Role - Number
Figure 1

CAPITA

Property & Infrastructure St David's House, Pascal Close, St Mellons, Cardiff, CF3 0LW 029 2080 3500

www.capitaproperty.co.uk Capita Property and infrastructure Ltd.

| | 11 | 12 | 13 | 14 | 15 | 16 | 17 | 18 | 19 | 20 |
|-----------------|----------------------|----------------------|--------------|--|--------------------------|---|-------------------------------------|---|--------------------------|--------------------------|
| Police Ref: | 00004/16 | 00050/16 | 00144/16 | 15317 | 00297/16 | 00374/15 | 00375/15 | 00410/16 | 00485/15 | 00583/12 |
| Day: | Saturday | Friday | Saturday | Friday | Monday | Friday | Sunday | Tuesday | Monday | Tuesday |
| Date: | 09/01/2016 | 22/01/2016 | 20/02/2016 | 28/04/2017 | 11/07/2016 | 06/02/2015 | 31/05/2015 | 06/09/2016 | 07/09/2015 | 09/10/2012 |
| Time: | 21:20 | 23:12 | 12:26 | 09:06 | 13:07 | 11:30 | 00:13 | 08:30 | 11:37 | 20:07 |
| Visibility: | Dark | Dark | Light | Light | Light | Light | Dark | Light | Light | Dark |
| Road Condition: | Wet/Damp | Dry | Dry | Dry | Dry | Dry | Wet/Damp | Wet/Damp | Dry | Dry |
| Severity: | Slight | Serious | Slight | Slight | Slight | Slight | Slight | Slight | Slight | Slight |
| Conflict: | * P/C | c * | * M/C | | MC C | * | ♦ Kryz | C * * * * * * * * * * * * * * * * * * * | } | rck ← M/C |
| Weather: | Rain-no wind | Fine-no wind | Fine-no wind | Fine-no wind | Fine-no wind | Fine-no wind | Rain-no wind | Other | Fine-no wind | Fine-no wind |
| CFs: | Following too close. | Impaired by alcohol. | | Illness or disability, mental or physical | Failed to look properly. | Failed to look properly. | Slippery road due to weather. | Slippery road due to weather. | Failed to look properly. | Failed to look properly. |



Date Purpose of Issue Reference Plan Classification Commercial in Confidence

monmouthshire sir fynwy

B4245 From Parkwall R/A to east of the M4 Junction 23A

Stick Diagram - 01/10/2012 to 30/09/2017 Rogiet

Scale @ A3 Checked Approved NTS ΗK ΚE Project No. Date CS/090215 05/09/2018

Drawing Identifier BS1192
Project - Originator - Zone - Level - File Type - Role - Number Figure 2 P01.

CAPITA

Property & Infrastructure St David's House, Pascal Close, St Mellons, Cardiff, CF3 0LW 029 2080 3500

www.capitaproperty.co.uk Capita Property and infrastructure Ltd.

© Capita Property and infrastructure Ltd. P:\Schemes_CS\cs0958xx\cs095831\03 Delivery\04 Transport\01 CAD\Diagram\FIGURE 2.dwg

| | 21 | 22 | 23 | 24 | 25 | 26 | 27 | 28 | 29 | 30 |
|-----------------|---------------------------|--------------|--|-----------------------------------|--------------|---|----------------------|--------------------------|--------------------------------------|--------------------------|
| Police Ref: | 00082/13 | 00116/16 | 00133/15 | 00137/13 | 00269/15 | 00305/14 | 00404/15 | 00449/15 | 00556/12 | 00882/14 |
| Day: | Thursday | Thursday | Thursday | Thursday | Wednesday | Thursday | Tuesday | Tuesday | Thursday | Wednesday |
| Date: | 07/02/2013 | 24/03/2016 | 12/03/2015 | 21/03/2013 | 20/05/2015 | 05/06/2014 | 11/08/2015 | 15/09/2015 | 04/10/2012 | 20/08/2014 |
| Time: | 05:39 | 15:35 | 19:20 | 18:46 | 11:30 | 19:30 | 13:07 | 16:10 | 05:47 | 15:37 |
| Visibility: | Dark | Light | Dark | Dark | Light | Light | Light | Light | Dark | Light |
| Road Condition: | Dry | Dry | Dry | Wet/Damp | Dry | Dry | Dry | Dry | Wet/Damp | Dry |
| Severity: | Serious | Slight | Serious | Slight | Slight | Slight | Slight | Slight | Slight | Slight |
| Conflict: | C ★C* * * M/C | G * F | c * Light | C * * * * * | P/C ** | $ \begin{array}{c} C \longrightarrow *C \longrightarrow \\ x_{x_{x_{x_{x_{x_{x_{x_{x_{x_{x_{x_{x_{$ | G X C | P/C C | _c | * * * |
| Weather: | Fine-no wind | Fine-no wind | Fine-no wind | Fine-no wind | Fine-no wind | Fine-no wind | Fine-no wind | Fine-no wind | Fine-no wind | Fine-no wind |
| CFs: | Poor turn or manoeuvre | | Disobeyed automatic traffic signal | Wrong use of pedestrian crossing. | | Failed to look properly. | Following too close. | Failed to look properly. | Slippery road (due to weather) | Failed to look properly. |



Purpose of Issue

Reference Plan

Classification

Commercial in Confidence

monmouthshire sir fynwy

B4245 From Parkwall R/A to east of the M4 Junction 23A

Stick Diagram - 01/10/2012 to 30/09/2017 Caldicot.

Scale @ A3 Approved NTS ΚE Project No.

CS/090215 05/09/2018

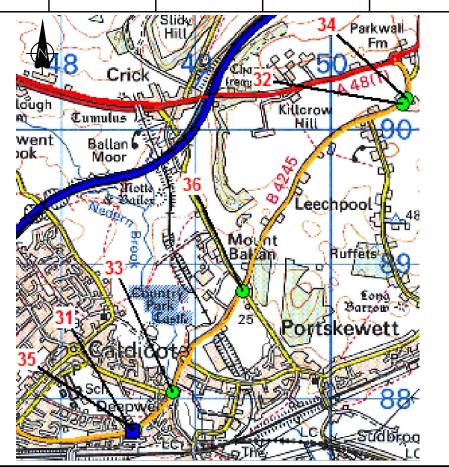
Drawing Identifier BS119.
Project - Originator - Zone - Level - File Type - Role - Number
Figure 3

CAPITA

Property & Infrastructure St David's House, Pascal Close, St Mellons, Cardiff, CF3 0LW 029 2080 3500

www.capitaproperty.co.uk Capita Property and infrastructure Ltd.

| | 31 | 32 | 33 | 34 | 35 | 36 |
|-----------------|--------------|-------------------------|--------------------------|--------------------------|-------------------|--|
| Police Ref: | 00035/13 | 00145/16 | 00148/14 | 00187/13 | 00496/16 | 00745/14 |
| Day: | Tuesday | Saturday | Wednesday | Sunday | Wednesday | Thursday |
| Date: | 29/01/2013 | 23/04/2016 | 05/03/2014 | 14/04/2013 | 26/10/2016 | 17/04/2014 |
| Time: | 07:55 | 16:27 | 16:36 | 14:42 | 17:28 | 08:48 |
| Visibility: | Light | Light | Light | Light | Light | Light |
| Road Condition: | Dry | Dry | Dry | Dry | Dry | Dry |
| Severity: | Slight | Slight | Slight | Slight | Serious | Slight |
| Conflict: | C →* P/C | ∫ M/C | C >*\(\mathbb{C}\) | C X C | \xrightarrow{c} | 7*C C |
| Weather: | Fine-no wind | Fine-no wind | Fine-no wind | Fine-no wind | Fine-no wind | Fine-no wind |
| CFs: | | Poor turn or manoeuvre. | Failed to look properly. | Failed to look properly. | Dazzling sun. | Failed to judge other persons path or speed. |



Rev Ny Jod Description Date Purpose of Issue Reference Plan Classification Commercial in Confidence

monmouthshire sir fynwy

B4245 From Parkwall R/A to east of the M4 Junction 23A

Stick Diagram - 01/10/2012 to 30/09/2017 Portskewett.

Scale @ A3 Checked Approved NTS ΗK ΚE Project No. Date

CS/090215

Drawing Identifier Project - Originator - Zone - Level - File Type - Role - Number P01.

05/09/2018

CAPITA

Property & Infrastructure St David's House, Pascal Close, St Mellons, Cardiff, CF3 0LW 029 2080 3500

www.capitaproperty.co.uk Capita Property and infrastructure Ltd.

We | Listen Create Deliver

www.capita.co.uk/infrastructure